

TEAMS OFFICIALS' MEETING FOR SPRINT

26.11.2015 klo 18.00












Content

- Roll-call
- Organization and controllers
- Jury
- Timetable
- Event centre and Arena
- Competition details
- Quarantine and Start
- EmiTags
- Weather forecast
- Other details











Roll-call

- Belarus
- Bulgaria
- Czech Republic
- Estonia
- Finland
- Germany
- Great Britain

- Kazakhstan
- Latvia
- Lithuania
- Norway
- Russian Federation
- Sweden
- Switzerland











Organizers and controllers

Veli-Markku Korteniemi Chairman of the Organizing Committee

Marko Vapa Event Director

Velu Sipola Course Setter


Tommi Uusimäki Secretary General

Per Frost Senior Event Adviser

Tapani Partanen National Controller











Jury

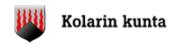
Alexander Bliznevskiy Russia

Roland Hellberg Sweden

Antti Myllärinen Finland











Friday 27th November - Sprint

9.00-19.00 Event office open

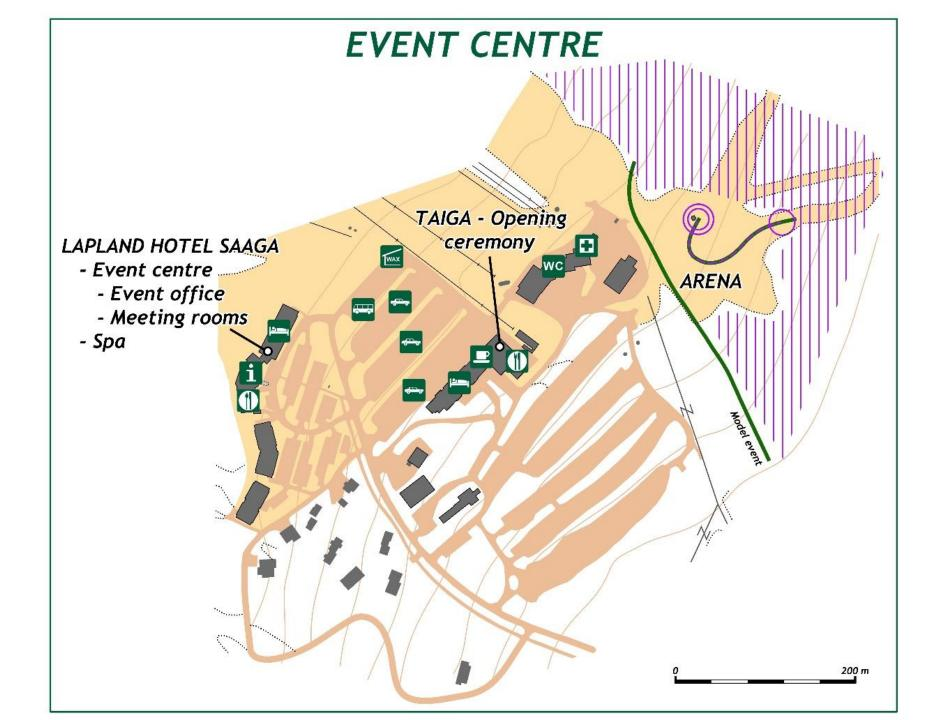
- 11.00 Sprint women, first start
- 11.00 Quarantine closing
- 12.00 Flowering Ceremony, Women
- 12.00 Sprint men, first start
- 13.15 Flowering Ceremony, Men
- 19.00 Opening ceremony & Prize giving ceremony of Sprint TAIGA RESTAURANT













Competition details

Course details	Men	Women
Length straight line	3,8 km	2,7 km
Length shortest sensible route choice	5,1 km	3,9 km
Total climb (shortest sensible route)	70 m	55 m
Number of controls	11	9
Winning time	13 min	12 min
Max. time	40 min	40 min

Map scale 1:5000
Contour interval 5 m
Map size A4 (21 x 29 cm)
Area 1,3 km²
Crossroads/km² 170











Tracks

In total there are 21,5 km tracks of which

Very wide track 5-8 m (wide continuous line)

Wide track 2.5 m (continuous line) ——

Track 1.0-1.5 m (dashed line)

4,3km 20%

____ 1,2km 6 %

--- 16,0km 74%



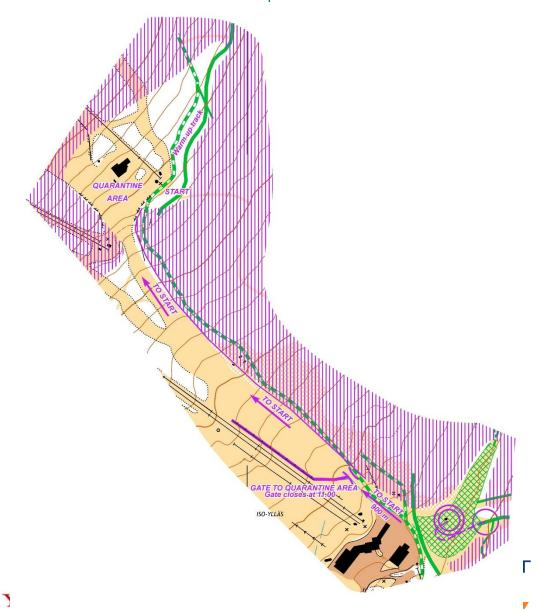








Start map





Quarantine area

- Quarantine area is 900 m from Arena
- Gate to Quarantine area is 100m from Arena
- GATE CLOSES at 11.00

- Quarantine at Aurinkoravintola
 - Warm space & Toilets
 - Possibility to warm up
- Clothing transportation from Quarantine area to Arena











Start

- Individual start, 1 min start interval
- The start is situated 900 m from the competition center. Follow the tape marking to starting area.


Starting procedure in the starting grid is

- Number bibs are checked 4 minutes before the start
- Clearing of the emiTag is done 3 minutes prior to starting
- The map of competition area can be seen 2 minutes before the starting time
- The competitor may proceed to starting line 1 minute before start.
- The competitor is allowed to place the map into map holder 15 s prior to start.

The competitor must ensure that she/he gets the right map. The marked track from starting line to Start-point (location of the start triangle) must be followed strictly.











GPS, EmiTag and TV

- All competitors have GPS device
 - Installed to number vest 4 min before start

- 2 emiTags
 - Both to same hand
 - 10xx is primary and "Yellow" is back-up
 - In Finish only the primary Tag will be red
- There is some TV crew in the forest
 - Will follow athletes with head cam between some controls












Weather forecast (26.11. 17:00)



Sää tuntuu kuin



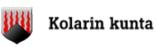
Sateen todennäköisyys ja määrä

< 10 %	10 %	40 %	90 %	20 %	10 %	< 10 %	30 %
0.0	0.0	0,2	22	12	0.0	0.0	0.1
mm	mm	mm	mm	mm	mm	mm (6 h)	mm

Finnish Meteorlogian Institute - Yllästunturi












Detailed program – FRIDAY 27th November

9.00-19.00	Event office open	Lapland Hotel Saaga
11.00 12.00	Sprint women Flowering Ceremony, Women	Arena Arena
12.00 13.15	Sprint men Flowering Ceremony, Men	Arena Arena
15.00	Deadline of entry for Sprint Relay	Event Office
18.00	Team officials' meeting, Sprint Relay	Lapland Hotel Saaga
19.00	Opening ceremony & Prize giving ceremony of Sprint	TAIGA Restaurant











Thank you!

Any questions?







